9-1-1 Database Work

MSAG and Map Clean-Up Projects

Master Street Address Guide (MSAG)

 The MSAG is a tabular listing of all streets with the low and high address ranges that fall within a specified community and a unique ESN (emergency service number)

Used for 9-1-1 database verification

MSAG Responsibility

- Streets and addresses belong to each local government, it is the responsibility of that jurisdiction to ensure information is correct with phone companies that provide service in your area.
- Each jurisdiction should have a dedicated person to help with addressing/mapping questions. This person is referred to as the "MSAG Coordinator".
- In some cases, authorization is given for an MSAG Coordinator to cover multiple jurisdictions.

Creation of the 9-1-1 Database

- All customer records are loaded to the master 9-1-1 database by each phone company
- Each telephone company still maintains own database for internal purposes (911, directory, billing, service, etc.)
- Records must "FIT" the MSAG
 - (point of validation)



National Standards for Addressing

Standards are in place for addressing. When using street directional and type (suffix) is important to follow standards.

Helpful documents:

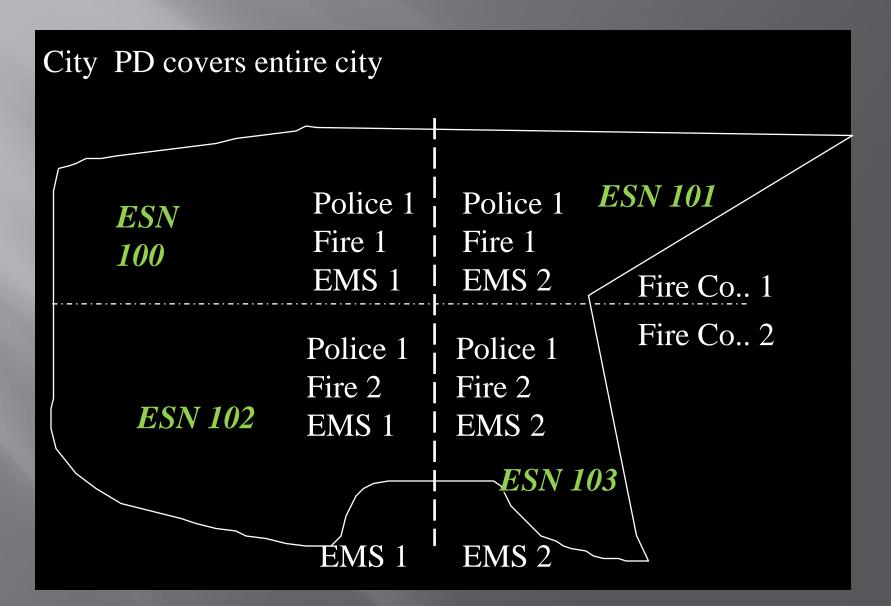
NENA- Synchronizing GIS with MSAG & ALI- 71-501 v1

https://www.nena.org/?page=synch_gis_msag_ali

USPS- Addressing Guidelines

http://pe.usps.gov/cpim/ftp/pubs/Pub28/pub28.pdf

Creating the MSAG



Sample MSAG

STREET	LOW RANGE	HIGH RANGE	ODD/EVEN	COMMUNITY	ESN	EXCHANGE
N 1ST STREET CT	1600	1873	В	BLUE SPRINGS	5	BLS
E 2TH ST	1705	3099	В	BLUE SPRINGS	5	BLS
E 4TH ST	100	199	В	BLUE SPRINGS	3	BLS
E 40 HWY	22600	23609	В	BLUE SPRINGS	5	BLS
E 40 HWY	23611	24399	В	BLUE SPRINGS	5	BLS
E 40 HWY	26000	29999	В	BLUE SPRINGS	5	BLS
E 40 HWY	29405	29405	0	BLUE SPRINGS	5	GRV
E AA HWY	100	1245	В	BLUE SPRINGS	5	BLS
E NEW 40 HWY	22401	25999	0	BLUE SPRINGS	5	BLS
E PINK HILL RD	104	649	В	BLUE SPRINGS	5	BLS
E SOUTH AVE	200	499	В	BLUE SPRINGS	5	BLS
E WALNUT ST	100	126	E	BLUE SPRINGS	5	BLS
RD MIZE RD	1100	1174	В	BLUE SPRINGS	5	BLS
MAIN ST	1744	1766	В	BLUE SPRINGS	5	BLS
NE ADAMS DAIRY PKWY	701	701	В	BLUE SPRINGS	5	BLS
N 1ST STREET CT	100	535	В	BLUE SPRINGS	3	BLS
NE BAY CT	206	376	В	BLUE SPRINGS	5	BLS
NE KNOX PL	1000	1099	В	BLUE SPRINGS	5	BLS



9-1-1 Community is the jurisdiction- within a city or unincorporated county

ALI Delivery

Deliver Customer Record Plus the Agency File:

Customer: 816-555-1234 (time) (date)

JOHN Q. PUBLIC

600 BROADWAY

KANSAS CITY MO

TELCO ATT

Agency: KC MO PD ESN 015

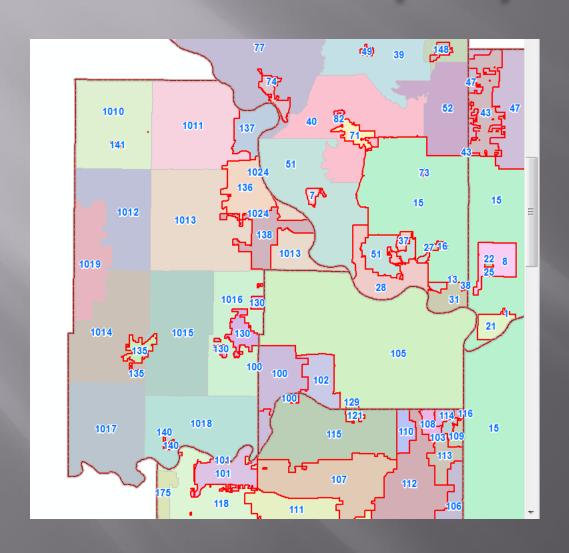
KC MO FD

KC MO EMS

ESN Breakdown

ESN	COMMUNITY	PSAP	LAW ENFORCEMENT	FIRE	EMS
1	AVONDALE	N KC PD	CLAY COUNTY SHERIFF	AVONDALE FD	KC MO EMS
2	BIRMINGHAM	CLAY COUNTY SHERIFF	BIRMINGHAM PD	CLAYCOMO FD	CLAYCOMO EMS
3	BLUE SPRINGS	BLUE SPRINGS PD	BLUE SPRINGS PD	PRAIRIE TOWNSHIP FIRE	PRAIRIE TOWNSHIP FIRE
4	BELTON	BELTON PD	BELTON PD	BELTON FD	BELTON FD
5	BLUE SPRINGS	BLUE SPRINGS PD	BLUE SPRINGS PD	CENTRAL JACKSON CO FD	CENTRAL JACKSON CO FD
6	CLAYCOMO	CLAY COUNTY SHERIFF	CLAYCOMO PD	CLAYCOMO FD	CLAYCOMO FD
7	FARLEY	PLATTE COUNTY SHERIFF	PLATTE COUNTY SHERIFF	SO PLATTE CO FD	MAST
8	GLADSTONE	GLADSTONE PD	GLADSTONE PD	GLADSTONE FD	GLADSTONE FD
9	GLENAIRE	CLAY COUNTY SHERIFF	CLAY COUNTY SHERIFF	PLEASANT VALLEY FD	LIBERTY EMS
10	GRANDVIEW	GRANDVIEW PD	GRANDVIEW PD	GRANDVIEW FD	GRANDVIEW FD

Emergency Service Number Map Layer





ESN is the unique set of law enforcement, fire and EMS response based on 911 community (city or unincorporated county) and PSAP.

When to submit MSAG/GIS changes

Examples of changes:

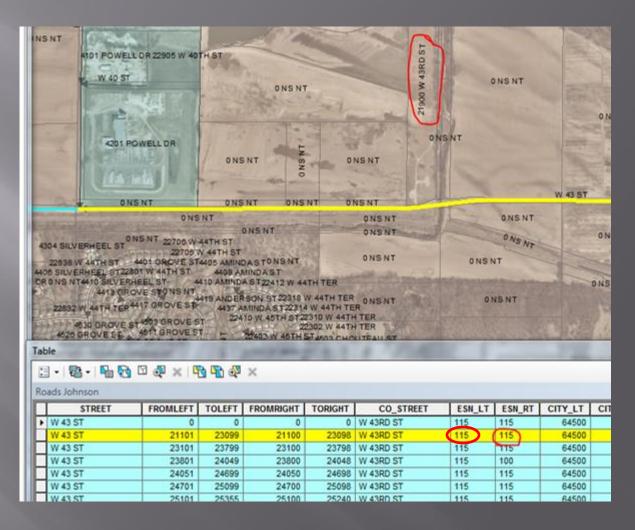
- New construction
- Changes to street names, directional, type
- Extending or reducing street ranges
- New political boundaries
- Adjustments to emergency services response areas

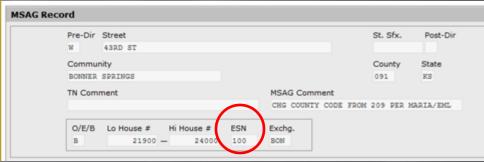
How to submit MSAG/GIS changes

MSAG changes may be made:

- Through a secure site online with your database provider
- Mass changes using a spreadsheet

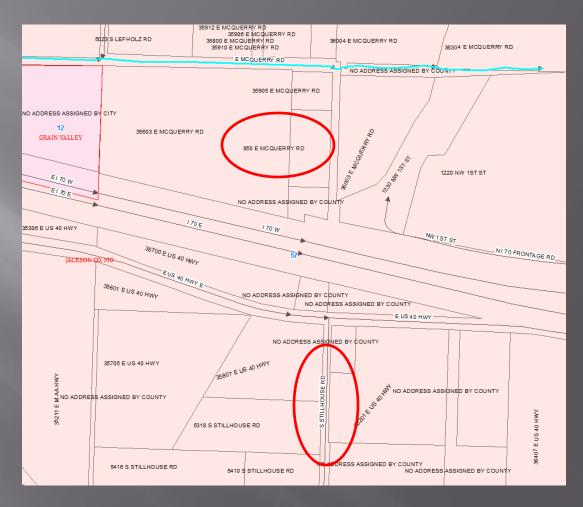
Example of MSAG to GIS errors





ESN does not match in MSAG and Map data

Example of MSAG to GIS errors



MSAG Re	cord		
	Pre-Dir Street N STILLHOUSE RD	St. Sfx.	Post-Dir
	Community JACKSON COUNTY	County 095	State MO
	TN Comment MSAG Comment ADD COUNTY CODE	PER SARAL	YN/MARC
	O/E/B Lo House # Hi House # ESN Exchg. B 850 - 850 57 OKGV		

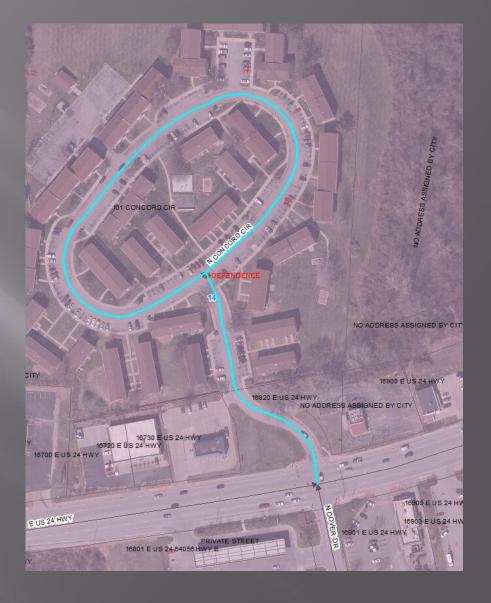
Addresses being used: 850 N Stillhouse Rd 850 S Stillhouse Rd 850 E McQuerry Rd

Home is not assessable from Stillhouse Rd.

Example of MSAG to GIS errors

STREET	COMMUNITY	ESN
406 N CONCORD CIR	INDEPENDENCE	14
508 N CONCORD CIR	INDEPENDENCE	14
703 N CONCORD CIR	INDEPENDENCE	14
802 N CONCORD CIR	INDEPENDENCE	14
805 N CONCORD CIR	INDEPENDENCE	14
806 N CONCORD CIR	INDEPENDENCE	14
1108 N CONCORD CIR	INDEPENDENCE	14
1109 N CONCORD CIR	INDEPENDENCE	14
1501 N CONCORD CIR	INDEPENDENCE	14
1903 N CONCORD CIR	INDEPENDENCE	14
2204 N CONCORD CIR	INDEPENDENCE	14
2403 N CONCORD CIR	INDEPENDENCE	14
2502 N CONCORD CIR	INDEPENDENCE	14

Pre-Dir Street N CONCORD CIR	St. Sfx. Post-Dir
Community INDEPENDENCE	County State 095 MO
TN Comment	MSAG Comment ADD COUNTY CODE PER SARALYN/MARC
O/E/B Lo House # Hi House B 101 — 27	
ed TN(s)	



All records in apartment complex errored because of duplicate line segments in map.

Phone Company Contacts

AT&T:

Database Manager Jennifer Knight <u>jv2339@att.com</u>
For access to website, contact <u>e911southwest@att.com</u>

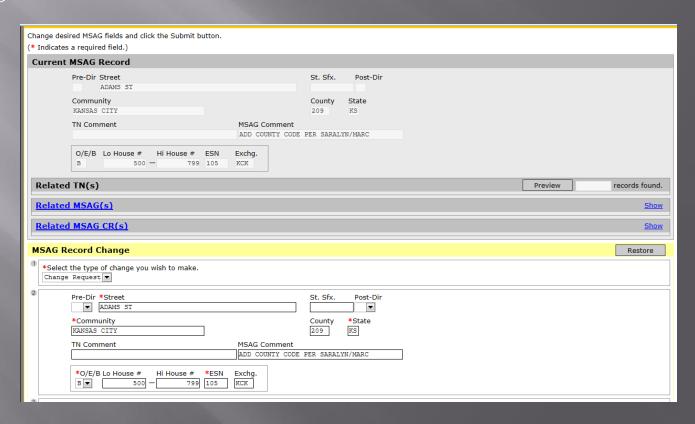
CenturyLink:

Database Manager Missy Greer, Missy.Greer@centurylink.com
For access to website, contact cs-centurylink-911@centurylink.com

NG911 contact Michelle Lewis, Michelle.A.Lewis@CenturyLink.com

AT&T secure site

This site works well for submitting a few changes or mass (common) changes





Mass changes using Excel

When numerous changes are needed, a spreadsheet may be more efficient.

DIR	STREET	LOW	HIGH	O/E/B	COMMUNITY	ESN	EXCH	COMMENTS
NE	BURGANDY CT	1200 1217	1499 1321	В	LEE'S SUMMIT	19	LSM	CHANGE LOW & HIGH
NE	IVORY LN	1600	1599 1649	В	LEE'S SUMMIT	19	LSM	INCREASE HIGH
NE	JADE CT DR	1525	1699 1627	В	LEE'S SUMMIT	19	LSM	CORRECT STREET TYPE & HIGH
NE	VALLEY FORGE DR	920	1499 1427	В	LEE'S SUMMIT	19	LSM	INCREASE HIGH
NE	WOODS CHAPEL RD	1500	1899 2099	В	LEE'S SUMMIT	19	IND	INCREASE HIGH
SW	REGENCY DR	2545 2543	2625	В	LEE'S SUMMIT	19	LSM	CHANGE LOW
					BLUE SPRINGS			
SW	CLARK RD	1506	1608	E	JACKSON COUNTY	5 55	BLS	CHANGE COMMUNITY, AND ESN
					JACKSON COUNTY			CHANGE COMMUNITY, ESN,
SW	CLARK RD	1601 1609	1609	0	BLUE SPRINGS	55 5	BLS	AND RANGE



When submitting changes, it's important to be consistent and clear. Be sure to verify any changes you request once the phone company advises the work is complete.

9-1-1 Error Reports

MSAG clean up is important but so are accurate customer records.

ANI/ALI errors should be reported to the 9-1-1 database provider any time there is a problem recognized by call takers.

Examples of problems:

- Record Not Found
- Incorrect address
- Incorrect ESN or community name
- Call misrouted to wrong agency
- Incorrect phone number

Changes with NG 9-1-1

- •MSAG & Map data will merge into one file
- •Will still need to maintain a list of valid addresses and streets for each jurisdiction
- •Emergency response areas
- •Your data must be in sync for the databases to merge

9-1-1 Data: we must all work together

Citizen Calls 9-1-1 Save **PSAP** Lives 9-1-1 Map **Database** Data **MSAG**